# Weed community of no-till avocado (*Persea americana* Mill.) crops in tropical highlands





Comunidad de arvenses en el cultivo de aguacate (*Persea americana* Mill.) sin labranza en el trópico alto

https://doi.org/10.15446/rfnam.v76n2.101345

Mateo Barrera Betancourt<sup>1</sup> and Darío Castañeda Sánchez<sup>1\*</sup>

# ABSTRACT

#### Keywords:

Importance value Mechanical management Perennial weeds Weed composition No-till avocado orchards in the highlands are gaining importance in eastern Antioquia, Colombia. To evaluate the influence of management, and edaphic properties on the composition of weed communities, 50 Hass avocado orchards were studied in nine municipalities of eastern Antioquia. The variables cover and presence of weeds were used to estimate relative frequency, dominance, and Importance Value (IV); weed management was characterized by a survey. The maximum moisture retention capacity and pH of the soil were also determined. The importance of species, rotation of management strategies, and herbicides were analyzed graphically. The association between weeds dominance, and factors, was evaluated by a generalized linear model. 66 dicots and 28 monocot weeds were classified. Out of the 10 most important species, three foreign species, *Melinis minutiflora* P. Beauv, *Digitaria horizontalis* Willd, and *Pennisetum clandestinum* Hoschst. Ex Chiov were the most representative. The municipalities are grouping the effects of similar management strategies in the territory. Chemical management favored the equilibrium of the weed composition, while mechanical management did not. Soil properties had less influence on the distribution and dominance of weeds.

#### RESUMEN

Palabras clave: Valor de importancia Manejo mecánico Arvenses perennes Composición de arvenses El cultivo de aguacate cada vez cobra mayor importancia en el altiplano de la subregión Oriente del departamento de Antioquia, Colombia. Para evaluar la influencia de diferentes formas de manejo y de algunas propiedades del suelo en la composición de la comunidad de arvenses se monitorearon 50 huertos de aguacate variedad Hass distribuidos en nueve municipios, de la subregión oriente de Antioquia. Las variables evaluadas fueron la cobertura y la presencia de arvenses, lo que permitió estimar la frecuencia y dominancia relativas, así como el valor de importancia (IV por sus siglas en inglés). El manejo se caracterizó a través de una encuesta, aplicada a los productores de los predios seleccionados. También se determinó la capacidad máxima de retención de humedad y el pH del suelo. La importancia de las arvenses, la rotación de las estrategias de manejo mecánico y el uso de herbicidas se analizaron gráficamente. La asociación entre la dominancia y los factores se determinó a través de un modelo lineal generalizado. Se clasificaron 66 especies de arvenses dicotiledóneas y 28 monocotiledóneas. De las 10 especies con mayor IV, tres especies foráneas Melinis minutiflora P. Beauv, Digitaria horizontalis Willd y Pennisetum clandestinum Hoschst. Ex Chiov fueron las más representativas. Los municipios agruparon los efectos de estrategias de manejo similares en el territorio, el manejo químico favoreció el equilibrio de la composición de arvenses, mientras que el mecánico lo desfavoreció. Las propiedades del suelo presentaron menor influencia en la distribución y dominancia de las arvenses.

<sup>1</sup> Universidad Nacional de Colombia sede Medellín, Colombia. Grupo Fitotecnia Tropical, AA. dacasta4@unal.edu.co<sup>1</sup>, mabarrerabe@unal.edu.co<sup>1</sup>.

\* Corresponding author



he most common avocado varieties grown in Colombia are Antillana (Persea americana Mill.), Guatemalteca (P. americana var. guatemalensis), and Mexicana (P. americana var. drymifolia), and hybrids between them (Vega 2012; Crane et al. 2013). Avocado crops in the lowlands have a precarious implementation of agronomics practices; however, the domestic markets prefer the product due to its bigger size and distribute it in bulk. Conversely, the cultivated area in the Colombian Andean Mountains have been expanding in the last two decades (15,530 ha) (MADR 2018), It has been stimulated mainly by exports mostly of the Hass variety due to both its pulp quality and high productivity (Arias et al. 2021). The expanding fields come from the conversion of pastures, meadows, and fallow lands, in areas with high slope (>75%) (MADR 2018). In the arable fields of the temperate regions, several authors agree that the most determinant factors in the weed species composition are the type and preceding crop, crop rotation, sowing season, and tillage intensity. Environmental factors such as altitude and soil properties, although significant, remain less relevant (Nowak et al. 2015; Wells et al. 2014; Hanzlik and Gerowit 2011; Pinke et al. 2010; Šilk et al. 2009). However, Pinke et al. (2012) studying the influence of the environment, management, and site context on species composition of summer arable weed vegetation found that even for intensified agriculture, the effects of environmental factors were more important than management strategies. In Colombia, the hill landscape where the Hass avocado variety is increasing prevents tillage during both crop establishment and maintenance (Vega 2012); moreover, the perennial characteristic of the crop does not allow crop rotations and reduce the strategies available within an integrated weed management program.

The management of perennial weeds is the principal concern for the crop. An increase has been observed because their root system is not disturbed by management practices, it is favored by low inter-specific competition, and most herbicides are not fully efficient (Bajwa 2014). Buhler et al. (1994) suggest that management of established perennial weeds in reduced tillage fields is ineffective and may increase the spread of roots with vegetative reproduction. Hatcher (2017) reported changes in weed floras associated with reduced-tillage

systems and cited, the increase of monocot and dicot species in the absence of tillage. Thereby, perennial weed dominance excludes floristically abundant annual species (Boatman et al. 2011); however, Buhler (1995) advises exercising caution before making statements of an increase of perennial weeds because the situation can vary among sites as a result of interactions of tillage with weed management practices, the environment, and initial perennial weed populations. Management practices such as selective application of systemic herbicides to tall-growing perennial weeds, row-space, and inter-row cultivation help reduce the density of perennial-species, regardless of the tillage system, to levels that do not reduce crop yields nor increase management costs (Streit et al. 2002). Exploration of weeds distribution and their interactions with other variables can help us adjust management strategies and establish ecological balances between weeds and crops (Olorunmaiye et al. 2011; Bastiaans et al. 2000).

The objective of the study was to evaluate the influence of weed management and edaphic properties on the composition of the weed communities, in no-till avocado orchards in the highlands of eastern of Antioquia, Colombia.

# MATERIALS AND METHODS Agroecological characteristics

Avocado orchards mainly Hass variety are expanding in the eastern Antioguia, in Colombia highlands (Figure 1). Table 1 shows the most representative soil type reliefs and Holdridge life zones and details the nine municipalities of the study. The eastern region has a broad diversity of environments and landscapes, with high and low hills, terraces, and alluvial plains. Its soil is formed from the weathering of igneous rocks and covered by a thin layer of volcanic ash, which give it andic properties. These soils are acid and have poor content of nutrients, high phosphorus fixation, and variable cation exchange capacity (Jaramillo 2009; IGAC 2007). According to Holdridge's life zone classification system, there are two land areas: the lower montane moist forest and the lower montane wet forest (Holdridge 2000). The study region presents an altitudinal range between 1,800 and 2,500 masl, an average annual temperature of 17 °C and rainfall of 2,000 mm (IGAC 2007).

Table 1. Description of the most representative soil taxonomic units of	of the study region including the Holdridge life zones (IGAC 2007).
---	---

Municipalities	Soil taxonomic units	Description	Relief	Holdridge life zone			
	Typic Hapludands	Deep to moderately					
San Vicente, El Peñol, Rionegro, Guarne, Marinilla, El Santuario, El Carmen de Viboral	Typic Fulvudands	deep soils, well drained, medium textures,		bh-MB			
	Hydric Hapludands	strong (pH=5.1-5.5) to moderately (pH=5.6- 6.0) acidic, low fertility (interchangeable bases 3.01-6.0).	Highlands in relief of hills and hills				
El Retiro, La Ceja, El Carmen de Viboral	Typic Dystrudepts	Deep and well-drained soils, fine to medium textures, moderately acidic (5.6–6.0), low	Relief slightly undulating to moderately steep; long, straight or	bh-MB, bmh-MB			
		fertility (interchangeable bases 3.01-6.0)	convex slopes ranging from 7 to 75%				

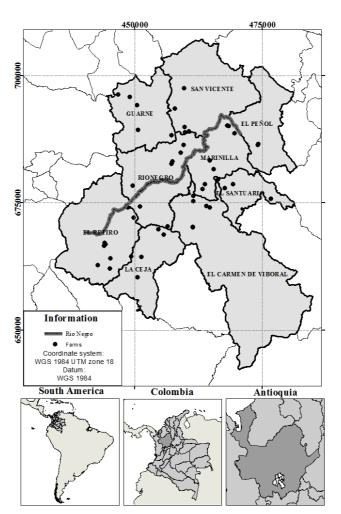


Figure 1. Map of the spatial distribution of the fifty avocado orchards, situated in the highlands of the eastern, Antioquia, Colombia.

#### Sampling

The fieldwork took place between 2016 and 2017 in 50 Hass avocado orchards distributed in nine municipalities (Table 1). The perimeter of the avocado orchards was established with a 62sc Garmin map GPS receiver, configured under the WGS84 UTM projection system zone 18N. The coordinates of 20 sampling points elaborated with mesh distribution on the digital map of each orchard plot were exported to the GPS (Figure 1). Each sampling site was identified in the field of the orchards surveyed using the GPS.

#### Evaluation and identification of weeds

The weeds were sampled among the crop grooves, avoiding the dripping of the trees and considering tree shading, the applied organic matter, and the manual handling that limits the representation of the established weeds in the system. A square frame (0.5x0.5) m was set to define each sampling point. The frequency (F%) (Equation 1) and dominance (d%) (Equation 2) were calculated based on the presence and visual cover (%) of each species identified in the frames.

$$F_{spi} = \frac{\sum_{i=1}^{n} x_{spi}}{n} * 100$$
 (1)

$$dspi = \frac{\sum_{i=1}^{n} c_{spi}}{n} * 100$$
 (2)

Where, for *i-n* species,  $F_{spi}$ : average frequency (%),  $x_{spi}$ : frames with the specie n: total sites in the orchards,  $d_{spi}$ : average dominance (%), and  $c_{spi}$ : visual cover of specie in the frame.

Their relative composition was estimated using the expressions in the Equations (3, 4).

$$Fr_{spi} = \frac{F_{spi}}{\sum_{i=1}^{p} F_{spi}}$$
(3)  
$$dr_{spi} = \frac{d_{spi}}{\sum_{i=1}^{p} d_{spi}}$$
(4)

The Importance Value (IV) (Equation 5), which reveals the significance of the species in the weed composition, was estimated as the sum of the relative frequency and the relative dominance.

$$IV_{spi} = dr_{spi} + F_{spi}$$
(5)

The IV is a modified indicator of the phytosociological importance of weed types in a community; it compares them individually and jointly by the frequency and dominance (Bhadra and Pattanayak 2016). We classified the weed biotypes in the Medel herbarium of Universidad Nacional de Colombia.

#### Weed management and edaphic variables

A semi-structured survey was used to collect the information related to weed management. The categories defined to group the strategies were chemical and mechanical management. In the last group, the order of rotation of the tools was considered, such as brush cutters, machete, or manual eradication (Table 2). In the case of chemical management, it is important to ask about the types of herbicides used. In the soil, the evaluated variables were the maximum moisture retention capacity (MMRC) and pH. The MMRCs were determined using perforated cylindrical

Table 2. Weed management strategies evaluated in the avocado orchards of the eastern Antioquia, Colombia.

Rotations	Abbreviation	Group
Brushcutters	В	MC <sup>1</sup>
Brushcutters – Machete	B-Mch	MC
Brushcutters – Manual	B-Mn	MC
Brushcutters – Manual – Machete	B-Mn-Mch	MC
Machete	Mch	MC
Glyphosate	Glyphosate	$QC^2$
Paraquat	Paraquat	QC

<sup>1</sup>Mechanical management. <sup>2</sup>Chemical management.

brass boxes of volume 22 cm<sup>3</sup> and known weight. The soil samples dried at 105 °C were passed through a 1 mm sieve, packed in the cylinders, and weighed. The packed samples were saturated with water and the excess was drained. Finally, the cylinder with the moist soil was weighed and the MMRC (%) was estimated. The pH was determined by the potentiometric method in the laboratory on a 20 mL sample of dry soil suspended in 50 mL of water (soil - water ratio 1:2.5 V V<sup>-1</sup>) (Weil and Brady 2016). In both cases, each sampled site was evaluated by triplicated.

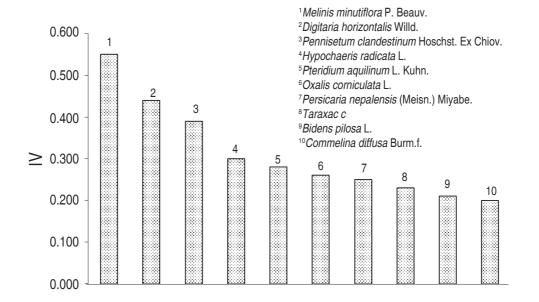
#### Statistical analysis

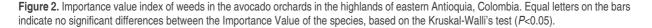
The statistical analysis of the data was made in three steps. 1) Selection of the ten species with the highest IV obtained as the average of all the IVs in the 50 farms and their average distribution in the territories, according to the farms monitored in each municipality. The differences between species in the IV was established by the Kruskal-Walli's test, given the non-normality of this variable. 2) Evaluation of the relationship between weeds dominance as response variable and factors: region (nine municipalities), management forms (five mechanical and two chemical), and soil (MMRC and pH) as explicative variables, and a non-linear Poisson link function through a generalized linear model. 3) Graphical description of the implemented weed management strategies. The Statistical analysis was

performed using the R Project programming language (The R Core Team 2021).

### RESULTS AND DISCUSSION Weed composition

In total, 94 weed species were identified, 66 dicots and 28 monocots, within 33 botanical families. The families Asteraceae and Poaceae stand out with the highest number of species. Figure 2 shows the 10 species of weeds with the highest IV. Two perennial and one annual species of the Poaceae family occupy the first three positions of the IV ranking. Melinis minutiflora P. Beauv, Digitaria horizontalis Wild, and Pennisetum clandestinum Hochst ex Chiov presented the largest population in the studied territory with average dominance values higher than 0.1 (10%), thus being dominant in six, five, and three municipalities out of the nine involved respectively (Table 3). The occurrence and dominance of the species Bidens pilosa L., Hypochaeris radiata L, Persicaria nepalense (Meisn.) Miyabe, and Taraxacum campylodes G.E. Haglund were low (Dominance<0.009) throughout the region. For the other species *Pteridium aquilinum* L. Kuhn, Oxalis corniculata L., Commelina diffusa Burm.f. the dominance was above 0.1 in at least one municipality and maximum in three (Table 3); this behavior is in the middle of the two previous groups.





#### 10292

Municipality	Bp <sup>1</sup>	Cd <sup>2</sup>	Dh <sup>3</sup>	Hr <sup>4</sup>	Mm⁵		Pc <sup>7</sup>	Pn <sup>8</sup>	Pa <sup>9</sup>	<b>Tc</b> <sup>10</sup>
Carmen de V.	0.016	0.026	0.132	0.057	0.028	0.110	0.100	0.088	0.013	0.035
El Peñol	0.063	0.107	0.151	0.000	0.000	0.000	0.127	0.079	0.029	0.000
El Retiro	0.078	0.015	0.072	0.042	0.191	0.015	0.117	0.027	0.097	0.001
El Santuario	0.001	0.045	0.073	0.016	0.136	0.000	0.113	0.006	0.127	0.008
Guarne	0.024	0.004	0.080	0.082	0.120	0.010	0.106	0.007	0.109	0.027
La Ceja	0.003	0.000	0.023	0.050	0.121	0.018	0.125	0.007	0.015	0.044
Marinilla	0.061	0.076	0.082	0.029	0.020	0.031	0.041	0.049	0.021	0.001
Rionegro	0.046	0.026	0.145	0.014	0.129	0.025	0.044	0.024	0.037	0.006
San Vicente	0.053	0.027	0.034	0.058	0.081	0.009	0.059	0.069	0.073	0.026

Table 3. Average dominance of the 10 largest IV species in Hass avocado crops in the highlands of eastern Antioquia, Colombia.

<sup>1</sup>Bidens pilosa L. <sup>2</sup>Commelina diffusa Burm. f. <sup>3</sup>Digitaria horizontalis Willd. <sup>4</sup>Hypochaeris radiata Falk. <sup>5</sup>Melinis minutiflora P. Beauv. <sup>6</sup>Oxalis corniculata L. <sup>7</sup>Pennisetum clandestinum Hochst. ex Chiov. <sup>8</sup>Persicaria nepalensis (Meisn.) Miyabe. <sup>9</sup>Pteridium aquilinum L. Kuhn. <sup>10</sup>Taraxacum campylodes G.E. Haglund.

Within the three most significant species, *M. minutiflora* and P. clandestinum are perennial, rhizomatous weeds with matted roots and grass-like, herbaceous habits. They are native to the highland regions of east Africa. D. horizontalis is an annual weed distributed in the high and humid lands of the savannah and forests of Africa. Although those three species are considered forage, in the tropic, they grow fast and have become dominant species in the cultivated fields, replacing the native flora (Romero et al. 2004). Furthermore, D. horizontalis is reported with the highest aggressiveness, mainly in annual crops (Giraldo-Cañas and Baptiste 2017; Johnson and Kent 2002). In the upland rice, densities of 10 plants m<sup>-2</sup> of this species reduce 40% of the production. There are few studies on the impact of this species in the perennial crops; however, Olorunmaiye et al. (2011) and Lemes et al. (2010) report intermediate to low interference in citrus and coffee, respectively.

#### Territory, soil, and agronomic management factors

Table 4 shows the dominance relationships of the 10 species with higher IV as a function of the factors, region, management strategies, and soil. The municipality was the most relevant characteristic related to species presence or absence in the distribution. In this sense, the orchards located in El Carmen de Viboral, had unfavorable conditions for the presence of weeds. Meanwhile, the other towns presented favorable conditions for some weeds and adverse for others. In the municipalities with less favorability producers have a better rotation of the chemical and

mechanical management strategies. Figure 3 shows the management strategies implemented in different farms and compares them by municipalities. 35% of the evaluated farms managed weeds by rotating brush cutters-manual-machete (B-Mn-Mch). Rionegro was the most representative with 8%, followed by Marinilla and El Retiro, representing 6% each. The brush-cuttersmanual (B-Mn) rotation practice in weed management represent 28% of participation and is the second most used procedure. The use of brush cutters (B) is in third place with 20%. The least used practices (10% and 8%) were the combination of brush-cutters-machete (B-Mch) and only the of machete (Mch), respectively.

On the other hand, chemical management is another of the strategies of great use in the territory; 80% of the 50 farms evaluated use glyphosate as one of their main management strategies, while paraquat occurred in 44% (Figure 4).

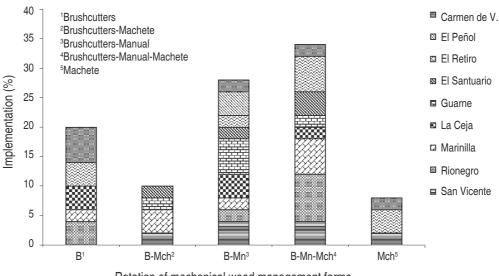
The differences in the weed composition to the municipality scale show the modulation groups by local practices according to the landscape effect. This view implies differential spatial dynamics for management, which may represent a lever to hinder, or favor weed spread and persistence in agroecosystems (Petit et al. 2013; Gabriel et al. 2009).

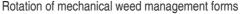
The dominance of *M. minutiflora* is favored significantly in five of the nine municipalities. Although the mechanical management did not show significant incidence, is

Factor		Species																		
1 40101	Bp <sup>1</sup>	Sig <sup>2</sup> .	Cd <sup>3</sup>	Sig.	Dh⁴	Sig.	Hr⁵	Sig	Мт <sup>6</sup>	Sig.	$Oc^7$	Sig.	Pc <sup>8</sup>	Sig.	Pn <sup>9</sup>	Sig.	$Pa^{10}$	Sig.	TC <sup>11</sup>	Sig
El Carmen de Viboral	-6.84	*12	-9.96	*	-13.02	*	-9.09	*	-3.55	*	_(13)	-	-17.74	*	-12.58	*	-17.74	*	-8.60	*
El Peñol	1.50	*	1.21	*	2.11	*	-1.58	*	-	-	-2.49	*	-	-	-	-	-	-	-1.16	*
El Retiro	1.14	*	-	-	-0.94	*	-	-	2.43	*	-1.89	*	-	-	-1.17	*	-	-	-0.91	*
El Santuario	-	-	-	-	-1.22	*	-1.28	*	1.74	*	-2.61	*	-	-	-1.65	*	-	-	-	-
Guarne	-	-	-1.27	*	-	-	1.37	*	1.71	*	-2.23	*	-	-	-1.46	*	-	-	-	-
La Ceja	-	-	-1.55	*	-1.58	*	-	-	1.46	*	-2.11	*	-	-	-1.72	*	-	-	1.02	*
Marinilla	1.40	*	0.84	*	-	-	-	-	-	-	-1.29	*	-	-	-	-	-	-	-0.97	*
Rionegro	0.89	*	-	-	-	-	-	-	2.12	*	-1.51	*	-	-	-1.09	*	-	-	-0.67	*
San Vicente	0.98	*	-	-	-1.40	*	-	-	-	-	-1.98	*	-	-	-	-	-	-	-	-
pН	-0.62	*	-	-	0.74	*	-	-	-1.42	*	0.33	*	1.12	*	0.57	*	1.12	*	-0.36	*
MMRC <sup>14</sup>	-	-	-	-	-	-	-	-	-	-	-	-	0.02	*	-	-	0.02	*	-	-
B-Mch <sup>15</sup>	-	-	-	-	-1.36	*	1.42	*	-	-	-1.71	*	-	-	-	-	3.27	*	-	-
B-Mn <sup>16</sup>	-	-	-	-	-	-	-	-	-	-	-1.75	*	-	-	-	-	0.81	*	-	-
B-Mn-Mch17	-	-	-	-	-1.40	*	-0.97	*	-	-	-1.87	*	-	-	-	-	1.62	*	1.06	*
Mch <sup>18</sup>	-	-	-	-	-1.68	*	-	-	-	-	-1.56	*	2.70	*	-	-	1.39	*	-	-
Glyphosate	0.01	*	0.01	*	-0.01	*	0.00	*	-0.01	*	0.01	*		-	-	-	-	-	-	-
Paraquat	-	-	-	-	-	-	0.02	*	-0.02	*	-	-	-0.01	*	0.02	*	-0.01	*	-0.01	*

**Table 4.** Association of factors municipality, weeds management, and soil pH and MMRC, with the dominance of the ten species of weeds with higher IV in Hass avocado orchards using a generalized lineal model with a non-linear Poisson link function.

<sup>1</sup>Bidens pilosa L. <sup>2</sup>Significance. <sup>3</sup>Commelina diffusa Burm.f. <sup>4</sup>Digitaria horizontalis Willd. <sup>5</sup>Hypochaeris radiata Falk. <sup>6</sup>Melinis minutiflora P.Beauv. <sup>7</sup>Oxalis corniculata L. <sup>8</sup>Pennisetum clandestinum Hochst. ex Chiov. <sup>9</sup>Persicaria nepalensis (Meisn.) Miyabe. <sup>10</sup>Pteridium aquilinum L. Kuhn. <sup>11</sup>Taraxacum campylodes G.E. Haglund. <sup>12</sup>Significant coefficients in the glm model *P*<0.05. <sup>13</sup>*P*>0.05. <sup>14</sup>Maximum Moisture Retention Capacity of soil (MMRC). <sup>15</sup>Management of weeds with brushcutters-manual. <sup>17</sup>Management of weeds with brushcutters-manual-machete.







# 10294

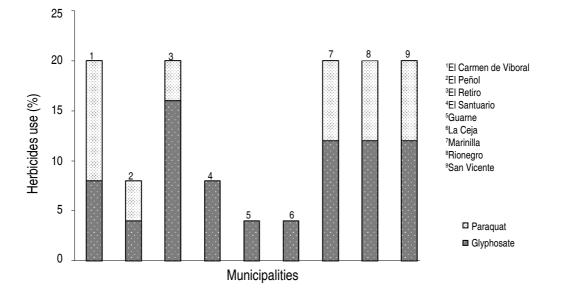


Figure 4. Type of herbicides used in Hass avocado orchards according to the municipality of the eastern region, Antioquia Colombia.

favorable for the propagation and tillering of this highly invasive species. Chemical management affects the dominance of this weed, and it is recommendable as a management strategy directed to its patches and thus favors the establishment of soft species. The municipality factor influenced the distribution of *D. horizontalis* significantly; being direct in one and inverse in five of them. Additionally, mechanical and chemical management factors impact the establishment of this species. Although most strategies work well, the brush cutter-manual-machete rotation is the most used method in the study region. The pH also had an indirect effect on *D. horizontalis*, thus indicating a positive relation with the acidic conditions of the soils.

The positive relationship of *P. clandestinum* with pH and MMRC factors evidenced a higher dominance of this species in wet soils with moderate acidity. This narrow-leaf (monocots) species presented positive relation with machete management (Mch) favors its competence and dispersion capacity (reproduction by stolon). The use of paraquat diminishes the dominance of this species and promote the germination and growth of others. Regarding *H. radicata,* the municipality factor had a positive effect in one and negative in three of the nine sampled municipalities.

The chemical factor favors its establishment mainly because it eliminates the competition with the narrowleaf weeds and enables the germination of seeds from the seed bank (Schoenfelder et al. 2010). Mechanical management strategies also have a significant impact; the brush cutters-machete rotation is positive, and the brush cutters-manual-machete rotation is negative, for the dominance of this species. Kroon et al. (1987) evaluated the population dynamics of perennial grass and H. radicata under different mechanical management frequencies by density-dependent simulation models. The show that the cut favors the vegetative branch and consequently the increase in the size of the rosette. Manual weeding affects the *H. radicata* dominance since the plant cannot increase the rosette. This species can be said to be sporadic in the process of succession rather than a competing weed.

The species *B. pilosa* registered a low IV in all municipalities; nevertheless, the factor was favorable for its distribution in five of the nine evaluated municipalities. The chemical management of weeds was frequent in all territories, and the main active ingredient was glyphosate. The bare ground patches allow the germination of dormant seeds in the seed bank; consequently, less competitive species such as

*B. pilosa* have the opportunity to grow and increase their importance. The pH of the soil also has significant adverse effect (P < 0.05) in the dominance of the weeds.

Based on the results, the distribution of the *Commelina diffusa* Burm.f. species is regulated by the territory factor. Therefore, three municipalities reduced and two favored its dominance. The first ones made greater use of herbicides in orchards and later did the opposite. This result suggests that despite its low competitive capacity, it grows fast, and its establishment can be enhanced as a useful plant in the avocado orchards under reasonable herbicide use.

In the avocado orchards, *Oxalis corniculate* L, *Persicaria nepalensis (Meins) Miyabe* and *Taraxacum campylodes* G.E. Haglund are rare and non-aggressive species. Most of the factors have a negative impact. The positive effect of the chemical management on them is due to a decrease in the frequency and dominance of the most competitive weeds, i.e., mostly narrow-leaf species, principally. Furthermore, pH presented a direct relationship with *O. corniculata* and *P. nepalensis* species and inverse with *T. campylodes*.

#### CONCLUSIONS

Three foreign species dominate the weeds communities (IV>0.39) in the highlands with expanding avocado orchards in Antioquia, Colombia (*M. minutiflora, D. horizontalis, and P. clandestinum*). The high slopes restrict tillage and favor the distribution and dominance of these species in the territory. The municipalities are grouping the effects of similar management strategies and cultural practices in the region. The chemical management favored the equilibrium of the weed composition, while mechanical management did not, due to greater pressure on the most competitive species, thus favoring their establishment. Finally, the humidity and pH, although with significant effect, have less influence on weeds' distribution and dominance.

## ACKNOWLEDGMENTS

The Dirección de Investigación y Extensión (DIME), Universidad Nacional de Colombia at, Medellín, funded this investigation through the National program for research, creation, and innovation seedbeds, project 201010013115.

#### REFERENCES

Arias GJS, Hurtado-Salazar A and Ceballos AN (2021) Current overview of hass avocado in Colombia. Challenges and opportunities: a review. Ciência Rural 51(8):1-9. https://doi.org/10.1590/0103-8478cr20200903

Bajwa AA (2014) Sustainable weed management in conservation agriculture. Crop Protection 65:105-113. http://dx.doi.org/10.1016/j. cropro.2014.07.014

Bastiaans L, Kropff MJ, Goudriaan J and Laar HH (2000) Design of weed management systems with a reduced reliance on herbicides poses new challenges and prerequisites for modeling crop-weed interactions. Field Crops Research 67(2):161-179. https://doi. org/10.1016/S0378-4290(00)00091-5

Bhadra A K and Pattanayak SK (2016) Abundance or dominance: which more justified to calculate importance value index (IVI) of plant species. Asian Journal of Science and Technology 8(02):4304-4326. Available in: https://www.journalajst.com/sites/default/files/issuespdf/3354.pdf

Boatman ND, Jones NE, Conyers ST, Pietravalle S (2011) Development of plant communities on set-aside in England. Agriculture, Ecosystems and Environment 143(2011):8-19. https://doi.org/10.1016/j. agee.2011.05.003

Buhler D, Stoltenberg DE, Becker RL, Gunsolus J (1994) Perennial weed populations after 14 years of variable tillage and cropping practices. Weed Science 42:205-209. https://doi.org/10.1017/S0043174500080280

Buhler D (1995) Influence of tillage systems on weed population dynamics and management in corn and soybean in the Central USA. Crop Science 35 (5):1247-1258. https://doi.org/10.2135/ cropsci1995.0011183X003500050001x

Crane JH, Douhan G, Faber BA et al (2013) Chapter 8: Cultivars and rootstocks. pp. 234–267. In: Whiley A, Schaffer B and Wolstenholme B (eds.). The Avocado: botany, production, and uses. Second edition. Oxfordshire, Homestead. 559 p.

Gabriel D, Carver SJ, Durham H (2009) The spatial aggregation of organic farming in England and its underlying environmental correlates. Journal of Applied Ecology 46:323-333. https://doi.org/10.1111/j.1365-2664.2009.01624.x

Giraldo-Cañas D and Baptiste MP (2017) Capítulo 6: Fichas de especies exóticas de alto riesgo de invasión. pp. 71-234. In: Cárdenas D, Baptiste MP y Castaño N (eds.). Plantas exóticas con alto potencial de invasión en Colombia. Primera edición. Humboldt, Instituto SINCHI, Minambiente, Bogotá. 295 p. Disponible en: http://repository.humboldt. org.co/bitstream/handle/20.500.11761/32935/557.pdf

Hanzlik K and Gerowitt B (2011) The importance of climate, site and management on weed vegetation in oilseed rape in Germany. Agriculture, Ecosystems and Environment 141(2011):323-331. https:// doi.org/10.1016/j.agee.2011.03.010

Hatcher PE (2017) Chapter 13: Perennial weeds. pp. 389-412. In: Hatcher PE and Froud-Williams RJ (eds). Weed research: expanding horizons. John Wiley & Sons, New York. 432 p. https://doi. org/10.1002/9781119380702

Holdridge L (2000) Ecología basada en las zonas de vida. *IICA*, San José de Costarrica. 159 p.

IGAC (2007) Estudio general de suelos y zonificación de tierras, departamento de Antioquia. IGAC, Bogotá. 1074 p.

Jaramillo D (2009) Variabilidad espacial de las propiedades ándicas

de un andisol hidromórfico del Oriente antioqueño (Colombia). Revista Facultad Nacional de Agronomía 62(1):1-13. http://www.scielo.org.co/ pdf/rfnam/v62n1/a17v62n1.pdf

Johnson DE and Kent RJ (2002) The impact of cropping on weed species composition in rice after fallow across a hydrological gradient in West Africa. Weed Research 42(2):89-99. https://doi. org/10.1046/j.1365-3180.2002.00265.x

Kroon H, Plaisier A and Groenendael JV (1987) Density Dependent Simulation of the Population Dynamics of a Perennial Grassland Species, Hypochaeris radicata. Oikos 50(1):3-12. https://doi.org/10.2307/3565395

Lemes LN, Carvalho LB, Souza M and Alves PL (2010) Weed interference on coffee fruit production during a four-year investigation after planting. African Journal of Agricultural Research 5(10):1138-1143. Available in: http://hdl.handle.net/11449/1124

MADR - Ministerio de Agricultura y Desarrollo Rural de Colombia (2018) Cadena de Aguacate, indicadores e instrumentos. Minagricultura, Gobierno de Colombia, Bogotá. 22p. Disponible en: https://sioc. minagricultura.gov.co/DocumentosContexto/A1232-Bullets%20 aguacate%20Septiembre\_.pdf

Nowak A, Nowwak S, Nobis M, Nobis A (2015) Crop type and altitude are the main divers of species compositions of arable weed vegetation in Tajikistan. Weed Research 55:525-536. https://doi.org/10.1111/wre.12165

Olorunmaiye P, Egberongbe KR, Adeoye P et al (2011) Weed species composition of citrus-based cropping systems at National Horticultural Research Institute Ibadan, Nigeria. Agriculture and Biology Journal of North America 2(3):529–537. https://doi.org/10.5251/ abjna.2011.2.3.529.537

Petit S, Alignier A, Colbach N et al (2013) Weed dispersal by farming at various spatial scales. A review. Agronomy for Sustainable Development 33:205-217. https://doi.org/10.1007/s13593-012-0095-8

Pinke G, Karácson P, Czúcz B, Botta-Dukat Z, and Lengyel A (2012) The influence of environment, management and site context on species composition of summer arable weed vegetation in Hungary. Applied Vegetation Science 15(2012):136-144. https://doi.org/10.1111/j.1654-109X.2011.01158.x Pinke G, Pal R and Botta-Dukát Z (2010) Effects of environmental factors on weed species composition of cereal and stubble fields in western Hungary. Central European Journal of Biology 5(2):283-292. https://doi.org/10.2478/s11535-009-0079-0

The R Core Team (2021) R: A Language and environment for statistical computing. R Foundation for Statistical Computing, Vienna, Austria. URL https://www.R-project.org/

Romero C, Leonel L and Haridasan M (2004) Capim - gordura (*Melinis minutiflora* P. Beauv.), uma gramínea exótica que compromete a recuperação de áreas degradadas em unidades de conservação. Revista Árvore 28(5):739-747. http://dx.doi.org/10.1590/S0100-67622004000500014

Schoenfelder AC, Bishop J, Martinson H and Fagan W (2010) Resource use efficiency and community effects of invasive *Hypochaeris* radicata (Asteraceae) during primary succession. American Journal of Botany 97(11):1772-1779. http://dx.doi.org/10.3732/ajb.0900383

Šilk U, Vrbničanin S, Božic D Čarni A and Stevanović ZD (2009) Weed vegetation in the north-western Balkans: diversity and species composition. Weed Research 49(6):602-612. https://doi.org/10.1111/ j.1365-3180.2009.00726.x

Streit B, Rieger SB, Stamp P and Richner W (2002) The effect of tillage intensity and time herbicide application on weed communities and populations in maize in Central Europe. Agriculture, Ecosystem and Environment 92(3):211-224. https://doi.org/10.1016/S0167-8809(01)00307-3

Vega JY (2012) El aguacate en Colombia: estudio de caso de los montes de maría, en el Caribe Colombiano. Banco de la República, regional Cartagena. 45 p. Disponible en: https://www.banrep.gov.co/ es/node/27797

Weil RR and Brady NC (2016) The nature and properties of soil. Fifteen editions. Pearson, New Jersey. 1104 p.

Wells MS, Roberg-Horton SC and Mirsky SB (2014) Cultural strategies for managing weeds and soil moisture in cover crop based no-till soybean production. Weed Science 62:501-511. https://doi. org/10.1614/WS-D-13-00142.1